FALL RIVER

Fall River State Park is located between the Cross Timbers region and the grasslands of the Flint Hills just north of highway 400 on Z 50th Rd. The 1107acre park is a unique blend of forested flood plains, oak savannahs, and tallgrass prairie. Outdoor enthusiasts looking to get off the beaten track will find much to their liking in this beautiful outdoor setting.

Camping, swimming, boating, water skiing, hiking, and picnicking are popular pursuits at Fall River. Camping facilities include 45 electric/water campsites, more than 50 primitive campsites and three modern toilets/shower buildings. Children can enjoy the playgrounds and the mowed open areas for field games. Six hiking trails offer visitors a look at the flora and fauna of the region.

Canoeing is a favorite pastime on Fall River, which feeds into the 2,350-acre reservoir of the same name. Bird watchers, photographers, and naturalists will enjoy a variety of native plants and animals. Fall River offers good fishing opportunities for channel and flathead catfish, white bass, and crappie. More than 8,000 acres of public wildlife area adjacent to the park are managed for a variety of game and nongame species.

Fall River State Park provides rustic cabins with modern conveniences available to visitors year round. Cabins are located on the lake, in the Gobbler's Knob area, with a beautiful view of Fall River Reservoir and the surrounding tall grass prairie. Cabins are close to amenities such as boat docks for loading/unloading boats, playgrounds, horseshoe pits, shoreline fishing, and hiking. Scheduled park-sponsored outdoor programs are listed on ksoutdoors.com.

Enjoying the Trails

All the park's trails are open to foot and bicycle traffic. During high lake levels or heavy rains, portions of the trails may be hazardous or impassible. Biking is prohibited when the trail is wet enough that damage may occur.

Portions of the Quarry Bay trails may be open to archery hunting. The trails remain open during this period.

Fredonia Bay Trails

Casner Creek Trail is accessible at two trailheads: one in the Casner Creek Campground and one at the youth fishing pond at the entrance to South Rock Ridge Area. The trail leads through a wooded area and a profuse display of prairie wildflowers. It is a great trail for introducing children to hiking and to tallgrass prairie ecosystems. Casner Creek Trail is moderately difficult.

Turkey Run Trail runs through a wooded ravine, crosses an intermediate stream and ascends across the tallgrass prairie that features a breathtaking view of Fall River Lake and the Flint Hills. The edge effect from wooded ravine to prairie provides frequent sightings of white-tailed deer and other native wildlife. Bald Eagles are common sights during the winter months along the trail. The trail is rated moderately difficult to hike and open to foot and bicycle traffic.

Quarry Bay Trails

The ADA accessible Overlook Trail has a beautiful view of the lake. An interpretive sign with history of the flora and fauna allows viewing from a wooded deck.

Post Oak Trail loop takes you along a portion of Craig Creek, you will see post and blackjack oaks, lichen covered sandstone outcroppings, and open grass meadows. This gently rolling trail offers hikers or mountain bikers a moderate challenge.

Catclaw trail will take you through tallgrass prairie, sloping sandstone ridges, and wooded oak savannahs, a favorite feature is the panoramic view of lake. Native plants garnish the hillsides. The trail is moderate in difficulty, open to both foot and bicycles.

The Bluestem Prairie trail can be accessed by the Catclaw trail or the north end of the quarry in Quarry Bay. Native grasses dominate the landscape changing from high prairie to low woodlands. This is a moderate trail.

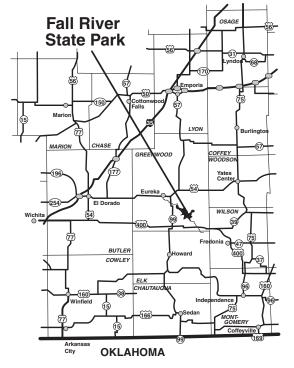
Your Help is Needed

Park lands are for the use of everyone. Please familiarize yourself with regulations to ensure that all visitors have an opportunity for a safe and enjoyable experience.

You can help develop, protect, and maintain the park's trails, facilities, and its natural wonders by becoming a volunteer or a member of the Friends Group.



Download the **Camplt KS** mobile app today and reserve your Kansas State Park campsite from anywhere, on any mobile device! Available now in the Apple App and Google Play stores.



General Area Map

Equal opportunity to benefit from programs described herein is available to all persons without regard to race, color, gender, sexual orientation, gender identity or expression, religion, national origin, ancestry, age, military or veteran status, disability status, marital or family status, genetic information or political affiliation. Concerns of discrimination should be sent to KDWP, 1020 S Kansas Ave., Topeka, KS 66612. 10/23



Fall River State Park 2350 Casner Creek Rd. Fall River, KS 67047

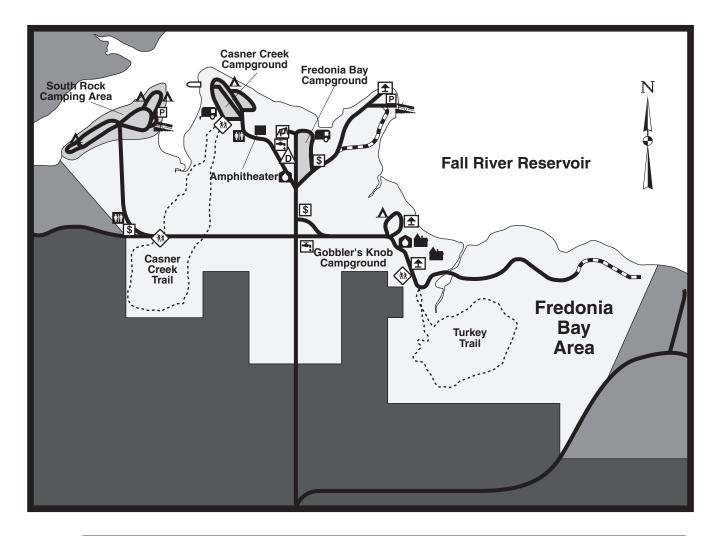
> Park Office (620) 637-2213

District Office (620) 431-0380

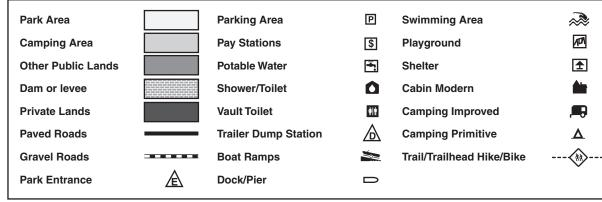
KDWPT.fallriversp@ks.gov ksoutdoors.com

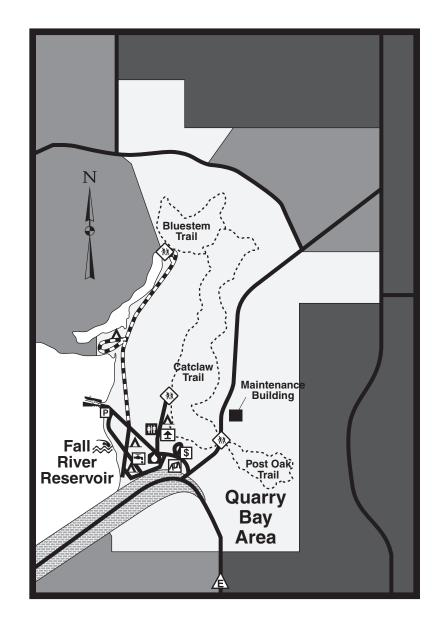
Department of

Wildlife and Parks



KANSAS STATE PARK LEGEND





FALL RIVER STATE PARK